SHADOW STUDIES

DECEMBER 2021

MARCH 21st

2021



MARCH 21 9:18am

- PROPOSED BUILDING
- EXISTING SHADOW
- AS-OF-RIGHT SHADOW
- PROPOSED SHADOW
- **EXISTING PARKS**
- SITE BOUNDARY





MARCH 21 10:18am

- PROPOSED BUILDING
- EXISTING SHADOW
- AS-OF-RIGHT SHADOW
- PROPOSED SHADOW
- EXISTING PARKS
- SITE BOUNDARY

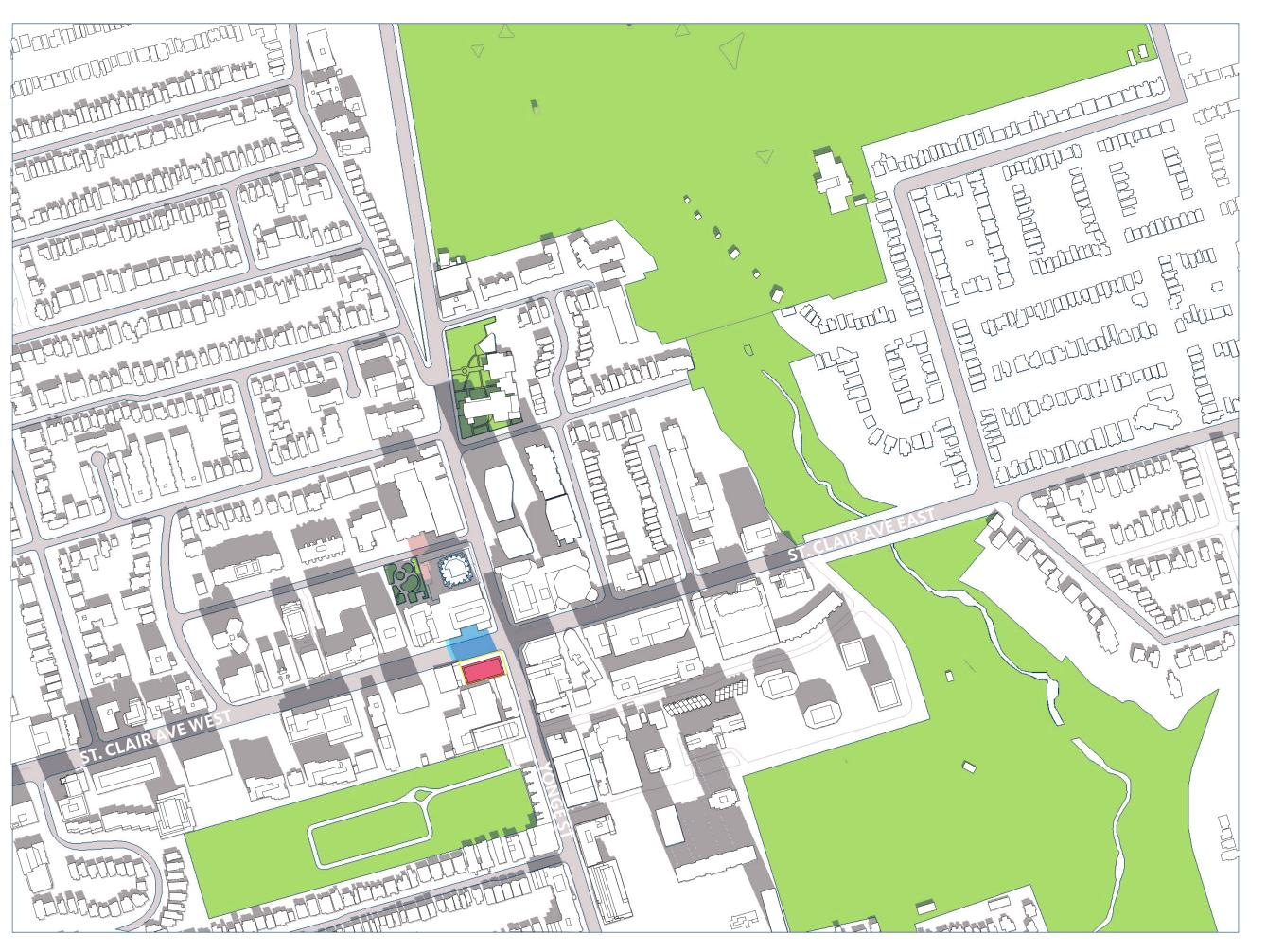




MARCH 21 11:18am

- PROPOSED BUILDING
- EXISTING SHADOW
- AS-OF-RIGHT SHADOW
- PROPOSED SHADOW
- **EXISTING PARKS**
- SITE BOUNDARY

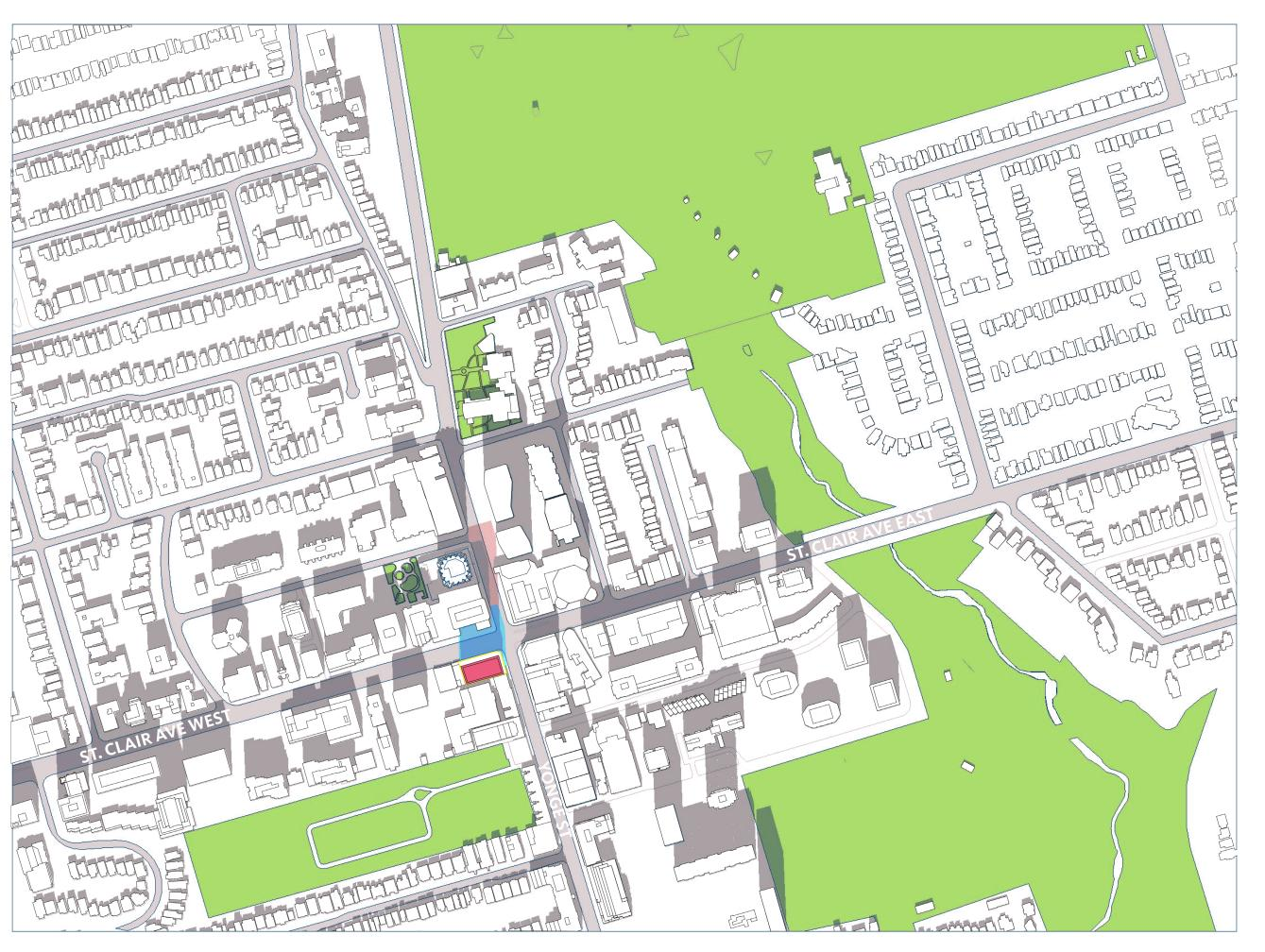




MARCH 21 12:18pm

- PROPOSED BUILDING
- EXISTING SHADOW
- AS-OF-RIGHT SHADOW
- PROPOSED SHADOW
- **EXISTING PARKS**
- SITE BOUNDARY





MARCH 21 13:18pm

- PROPOSED BUILDING
- EXISTING SHADOW
- AS-OF-RIGHT SHADOW
- PROPOSED SHADOW
- **EXISTING PARKS**
- SITE BOUNDARY

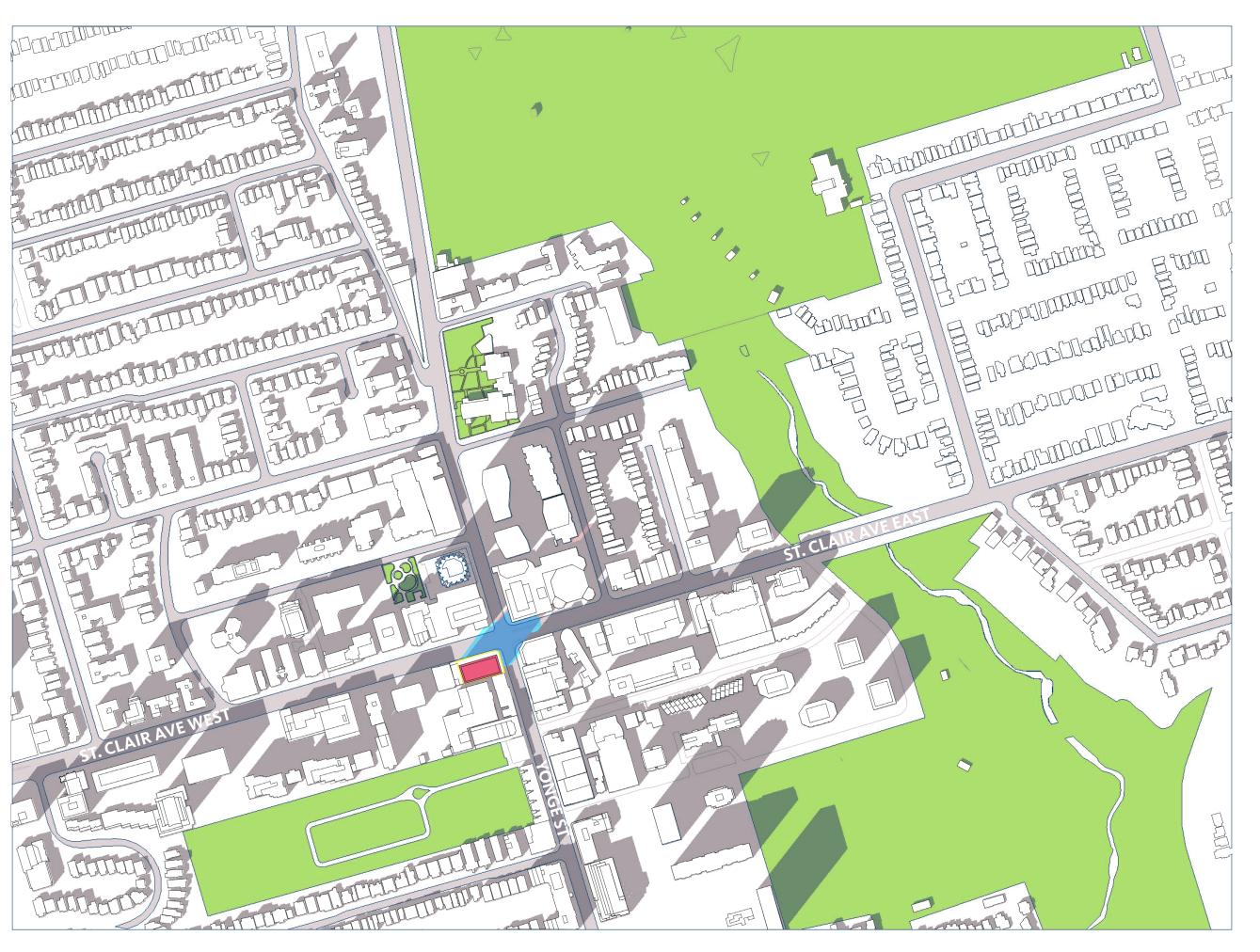




MARCH 21 14:18pm

- PROPOSED BUILDING
- EXISTING SHADOW
- AS-OF-RIGHT SHADOW
- PROPOSED SHADOW
- EXISTING PARKS
- SITE BOUNDARY





MARCH 21 15:18pm

- PROPOSED BUILDING
- EXISTING SHADOW
- AS-OF-RIGHT SHADOW
- PROPOSED SHADOW
- **EXISTING PARKS**
- SITE BOUNDARY





MARCH 21 16:18pm

- PROPOSED BUILDING
- EXISTING SHADOW
- AS-OF-RIGHT SHADOW
- PROPOSED SHADOW
- **EXISTING PARKS**
- SITE BOUNDARY

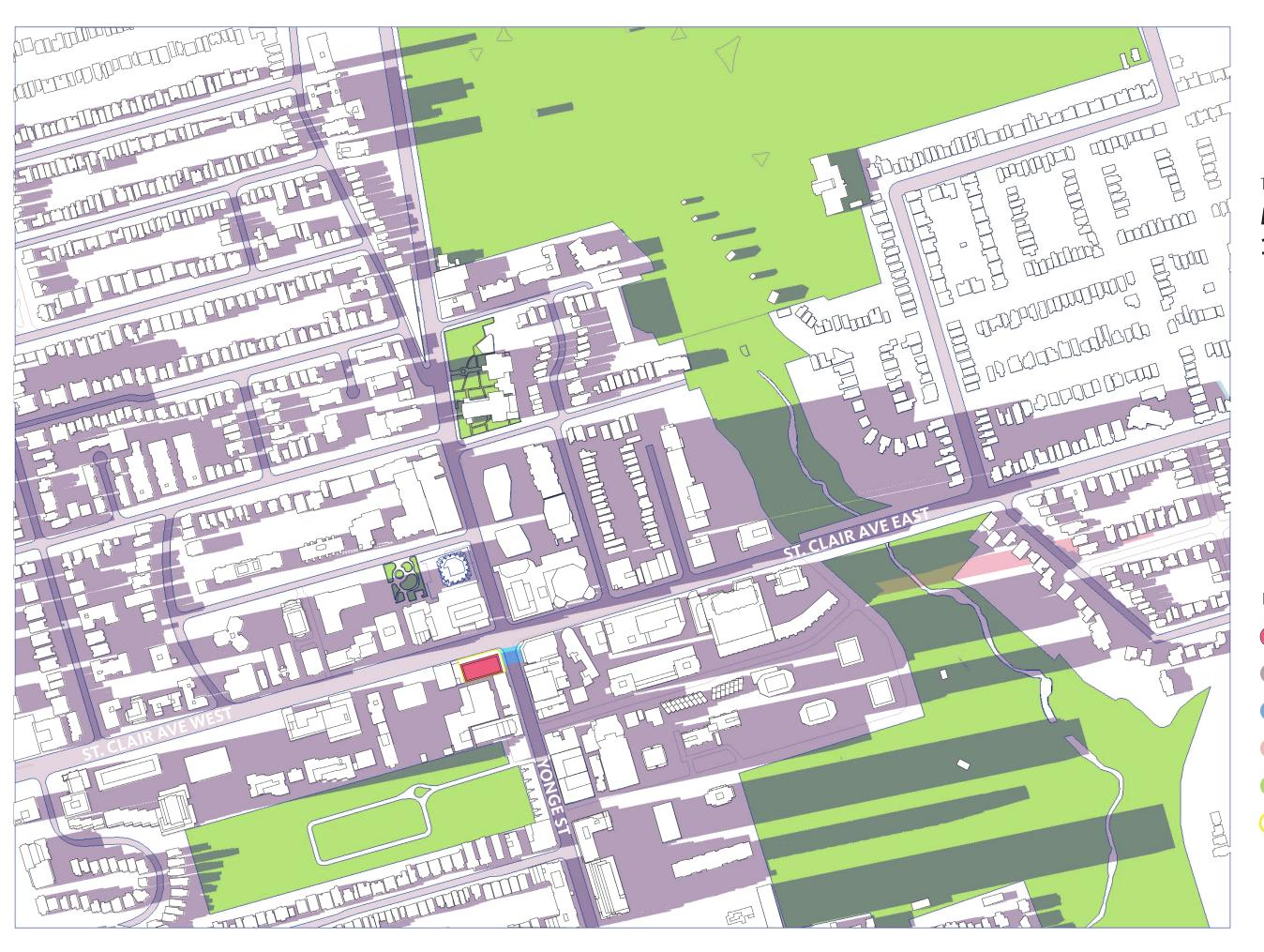




MARCH 21 17:18pm

- PROPOSED BUILDING
- EXISTING SHADOW
- AS-OF-RIGHT SHADOW
- PROPOSED SHADOW
- EXISTING PARKS
- SITE BOUNDARY





MARCH 21 18:18pm

- PROPOSED BUILDING
- EXISTING SHADOW
- AS-OF-RIGHT SHADOW
- PROPOSED SHADOW
- EXISTING PARKS
- SITE BOUNDARY



JUNE 21st

2021



JUNE 21 9:18am

- PROPOSED BUILDING
- EXISTING SHADOW
- AS-OF-RIGHT SHADOW
- PROPOSED SHADOW
- **EXISTING PARKS**
- SITE BOUNDARY





JUNE 21 10:18am

- PROPOSED BUILDING
- EXISTING SHADOW
- AS-OF-RIGHT SHADOW
- PROPOSED SHADOW
- **EXISTING PARKS**
- SITE BOUNDARY





JUNE 21 11:18am

- PROPOSED BUILDING
- EXISTING SHADOW
- AS-OF-RIGHT SHADOW
- PROPOSED SHADOW
- EXISTING PARKS
- SITE BOUNDARY





JUNE 21 12:18pm

- PROPOSED BUILDING
- EXISTING SHADOW
- AS-OF-RIGHT SHADOW
- PROPOSED SHADOW
- EXISTING PARKS
- SITE BOUNDARY





JUNE 21 13:18pm

- PROPOSED BUILDING
- EXISTING SHADOW
- AS-OF-RIGHT SHADOW
- PROPOSED SHADOW
- EXISTING PARKS
- SITE BOUNDARY

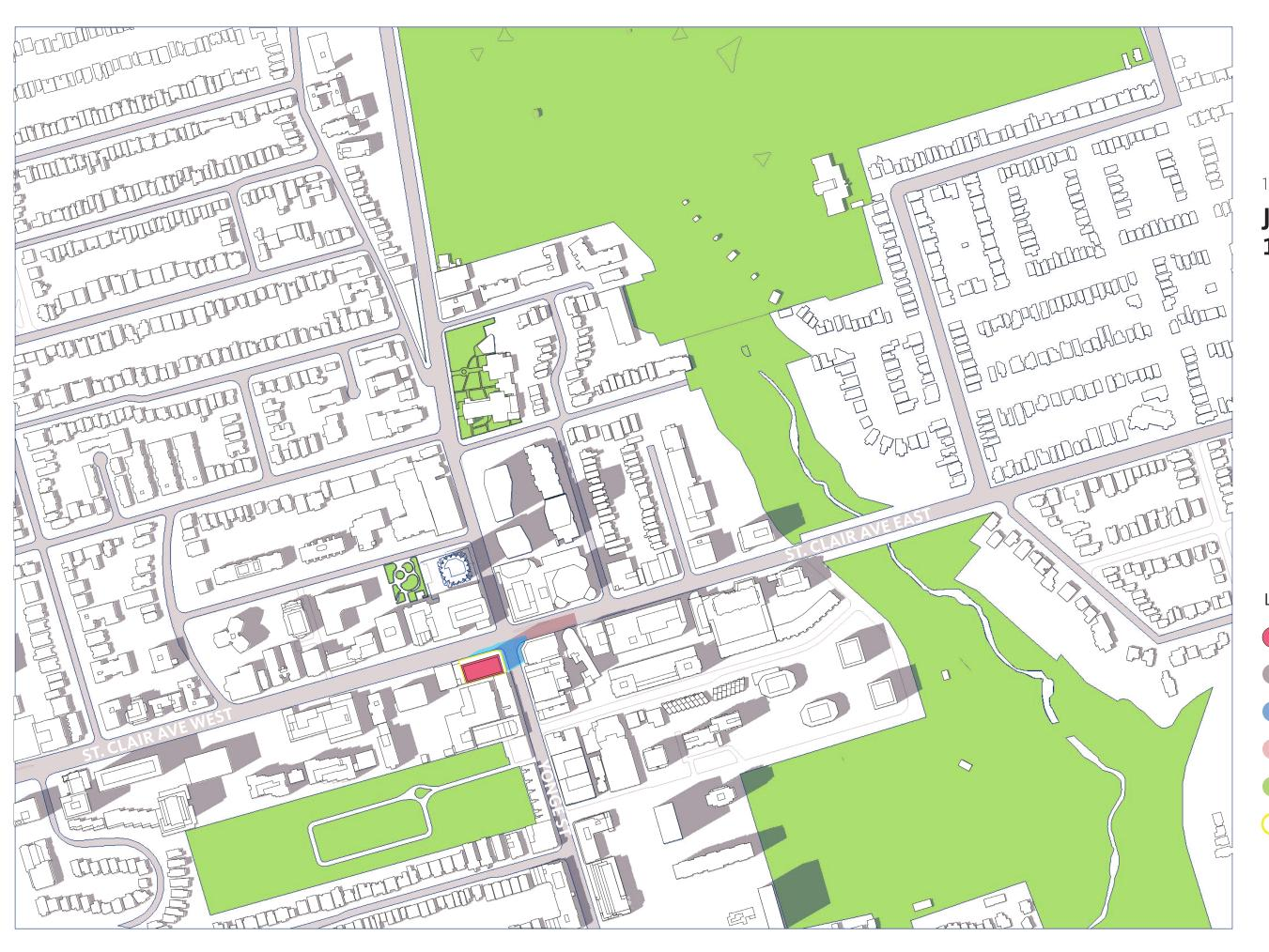




JUNE 21 14:18pm

- PROPOSED BUILDING
- EXISTING SHADOW
- AS-OF-RIGHT SHADOW
- PROPOSED SHADOW
- EXISTING PARKS
- SITE BOUNDARY

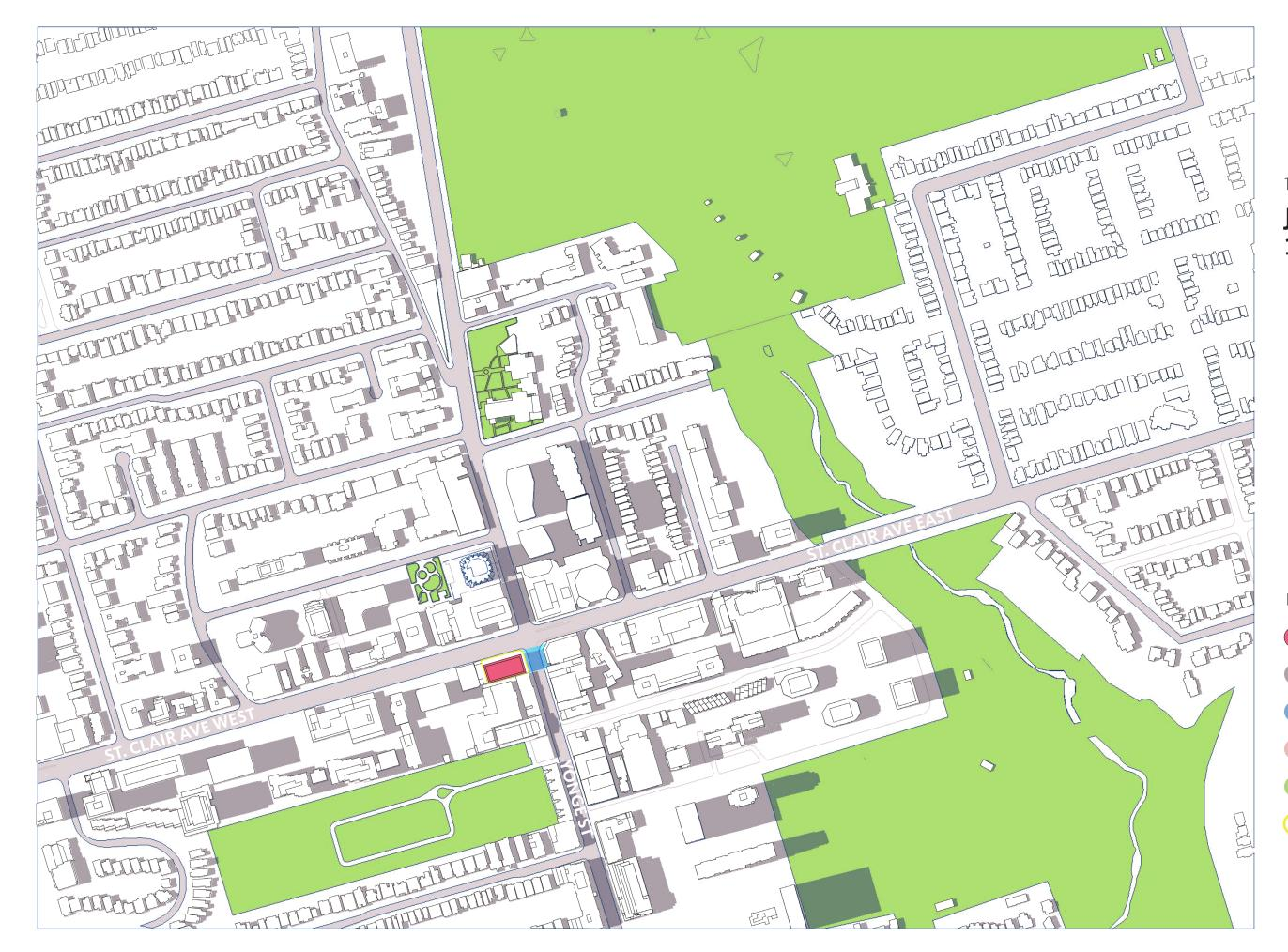




JUNE 21 15:18pm

- PROPOSED BUILDING
- EXISTING SHADOW
- AS-OF-RIGHT SHADOW
- PROPOSED SHADOW
- EXISTING PARKS
- SITE BOUNDARY





JUNE 21 16:18pm

- PROPOSED BUILDING
- EXISTING SHADOW
- AS-OF-RIGHT SHADOW
- PROPOSED SHADOW
- **EXISTING PARKS**
- SITE BOUNDARY





JUNE 21 17:18pm

- PROPOSED BUILDING
- EXISTING SHADOW
- AS-OF-RIGHT SHADOW
- PROPOSED SHADOW
- **EXISTING PARKS**
- SITE BOUNDARY





JUNE 21 18:18pm

- PROPOSED BUILDING
- EXISTING SHADOW
- AS-OF-RIGHT SHADOW
- PROPOSED SHADOW
- EXISTING PARKS
- SITE BOUNDARY



SEPTEMBER 21st

2021



SEPT 21 9:18am

- PROPOSED BUILDING
- EXISTING SHADOW
- AS-OF-RIGHT SHADOW
- PROPOSED SHADOW
- **EXISTING PARKS**
- SITE BOUNDARY





SEPT 21 10:18am

- PROPOSED BUILDING
- EXISTING SHADOW
- AS-OF-RIGHT SHADOW
- PROPOSED SHADOW
- EXISTING PARKS
- SITE BOUNDARY

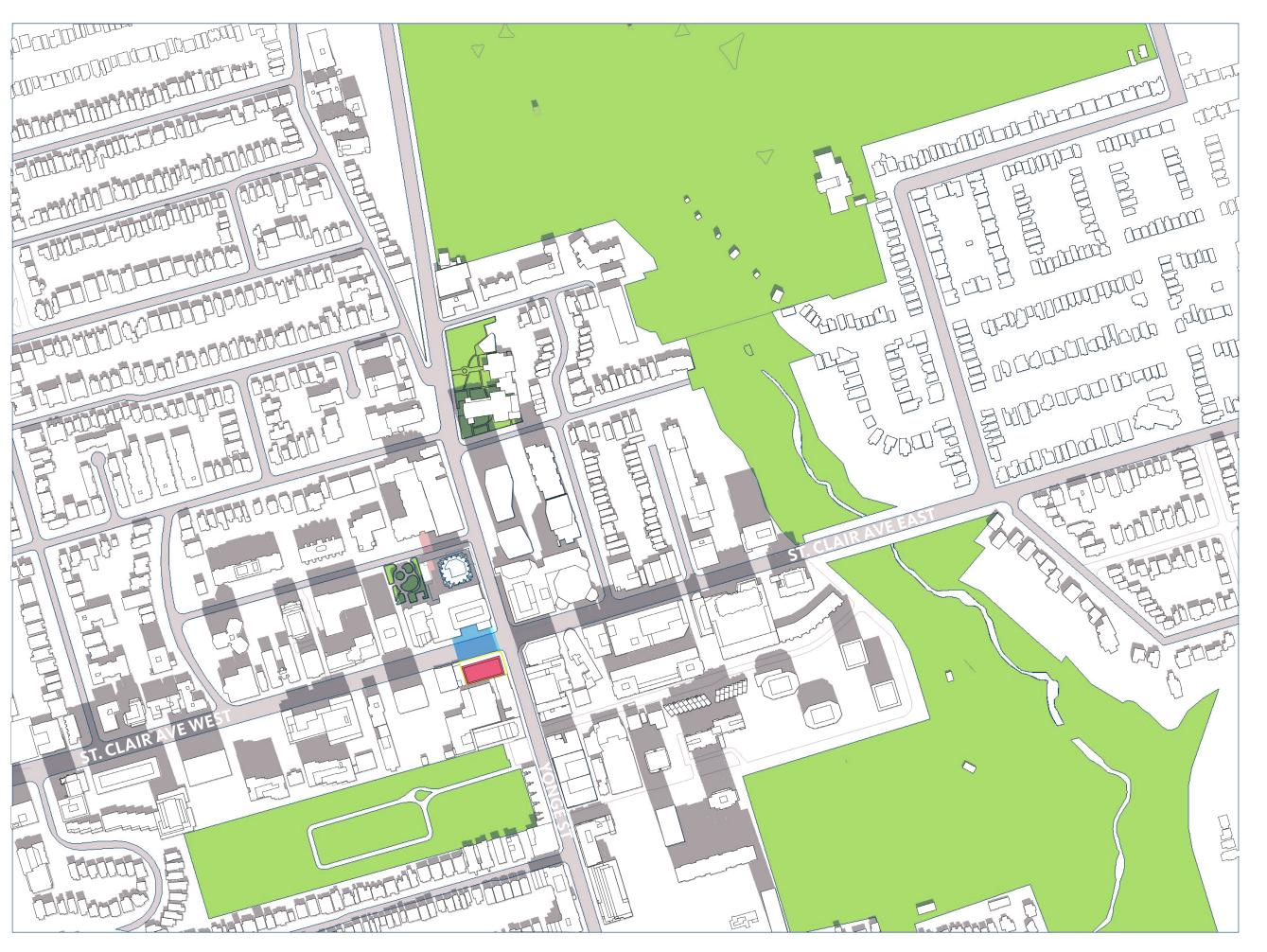




SEPT 21 11:18am

- PROPOSED BUILDING
- EXISTING SHADOW
- AS-OF-RIGHT SHADOW
- PROPOSED SHADOW
- EXISTING PARKS
- SITE BOUNDARY

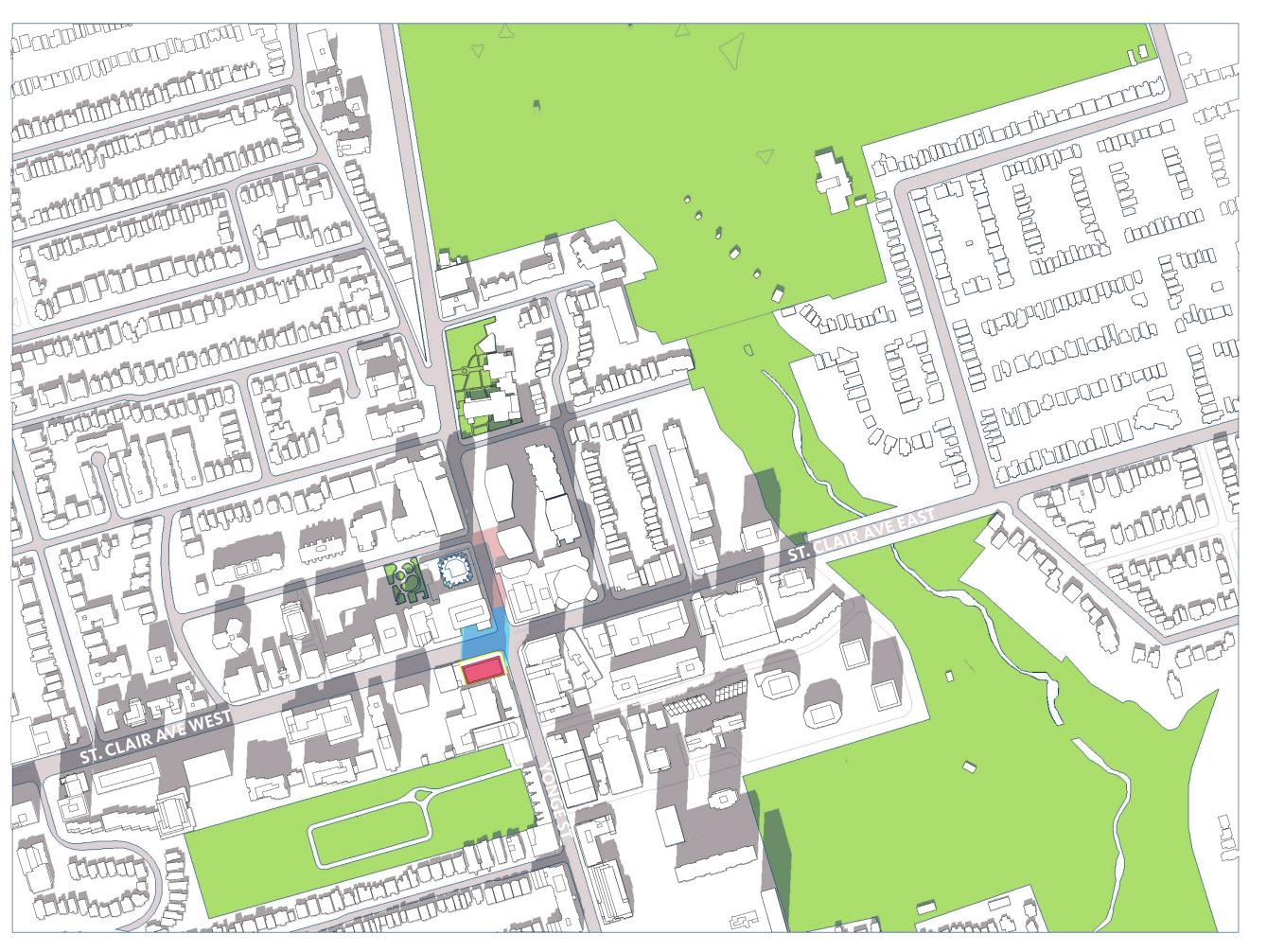




SEPT 21 12:18pm

- PROPOSED BUILDING
- EXISTING SHADOW
- AS-OF-RIGHT SHADOW
- PROPOSED SHADOW
- **EXISTING PARKS**
- SITE BOUNDARY





SEPT 21 13:18pm

- PROPOSED BUILDING
- EXISTING SHADOW
- AS-OF-RIGHT SHADOW
- PROPOSED SHADOW
- **EXISTING PARKS**
- SITE BOUNDARY





SEPT 21 14:18pm

- PROPOSED BUILDING
- EXISTING SHADOW
- AS-OF-RIGHT SHADOW
- PROPOSED SHADOW
- EXISTING PARKS
- SITE BOUNDARY





SEPT 21 15:18pm

- PROPOSED BUILDING
- EXISTING SHADOW
- AS-OF-RIGHT SHADOW
- PROPOSED SHADOW
- EXISTING PARKS
- SITE BOUNDARY





SEPT 21 16:18pm

- PROPOSED BUILDING
- EXISTING SHADOW
- AS-OF-RIGHT SHADOW
- PROPOSED SHADOW
- EXISTING PARKS
- SITE BOUNDARY





SEPT 21 17:18pm

- PROPOSED BUILDING
- EXISTING SHADOW
- AS-OF-RIGHT SHADOW
- PROPOSED SHADOW
- EXISTING PARKS
- SITE BOUNDARY





SEPT 21 18:18pm

- PROPOSED BUILDING
- EXISTING SHADOW
- AS-OF-RIGHT SHADOW
- PROPOSED SHADOW
- EXISTING PARKS
- SITE BOUNDARY



DECEMBER 21st

2021



DEC 21 9:18am

- PROPOSED BUILDING
- EXISTING SHADOW
- AS-OF-RIGHT SHADOW
- PROPOSED SHADOW
- EXISTING PARKS
- SITE BOUNDARY





DEC 21 10:18am

- PROPOSED BUILDING
- EXISTING SHADOW
- AS-OF-RIGHT SHADOW
- PROPOSED SHADOW
- EXISTING PARKS
- SITE BOUNDARY





DEC 21 11:18am

- PROPOSED BUILDING
- EXISTING SHADOW
- AS-OF-RIGHT SHADOW
- PROPOSED SHADOW
- **EXISTING PARKS**
- SITE BOUNDARY





DEC 21 12:18pm

- PROPOSED BUILDING
- EXISTING SHADOW
- AS-OF-RIGHT SHADOW
- PROPOSED SHADOW
- EXISTING PARKS
- SITE BOUNDARY





DEC 21 13:18pm

- PROPOSED BUILDING
- EXISTING SHADOW
- AS-OF-RIGHT SHADOW
- PROPOSED SHADOW
- **EXISTING PARKS**
- SITE BOUNDARY





DEC 21 14:18pm

- PROPOSED BUILDING
- EXISTING SHADOW
- AS-OF-RIGHT SHADOW
- PROPOSED SHADOW
- EXISTING PARKS
- SITE BOUNDARY





DEC 21 15:18pm

- PROPOSED BUILDING
- EXISTING SHADOW
- AS-OF-RIGHT SHADOW
- PROPOSED SHADOW
- **EXISTING PARKS**
- SITE BOUNDARY





DEC 21 16:18pm

- PROPOSED BUILDING
- EXISTING SHADOW
- AS-OF-RIGHT SHADOW
- PROPOSED SHADOW
- **EXISTING PARKS**
- SITE BOUNDARY

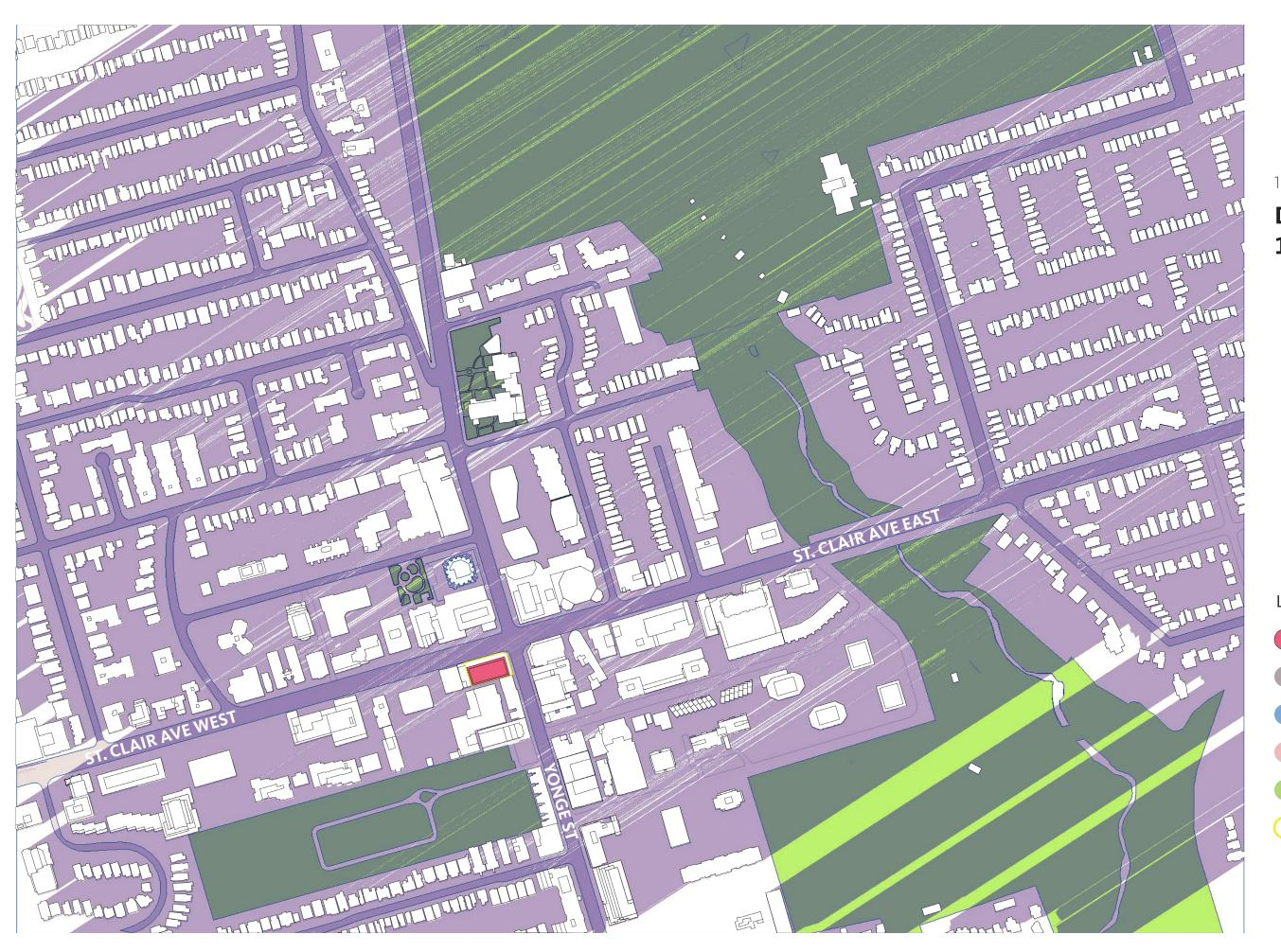




DEC 21 17:18pm

- PROPOSED BUILDING
- EXISTING SHADOW
- AS-OF-RIGHT SHADOW
- PROPOSED SHADOW
- EXISTING PARKS
- SITE BOUNDARY





DEC 21 18:18pm

- PROPOSED BUILDING
- EXISTING SHADOW
- AS-OF-RIGHT SHADOW
- PROPOSED SHADOW
- EXISTING PARKS
- SITE BOUNDARY

